
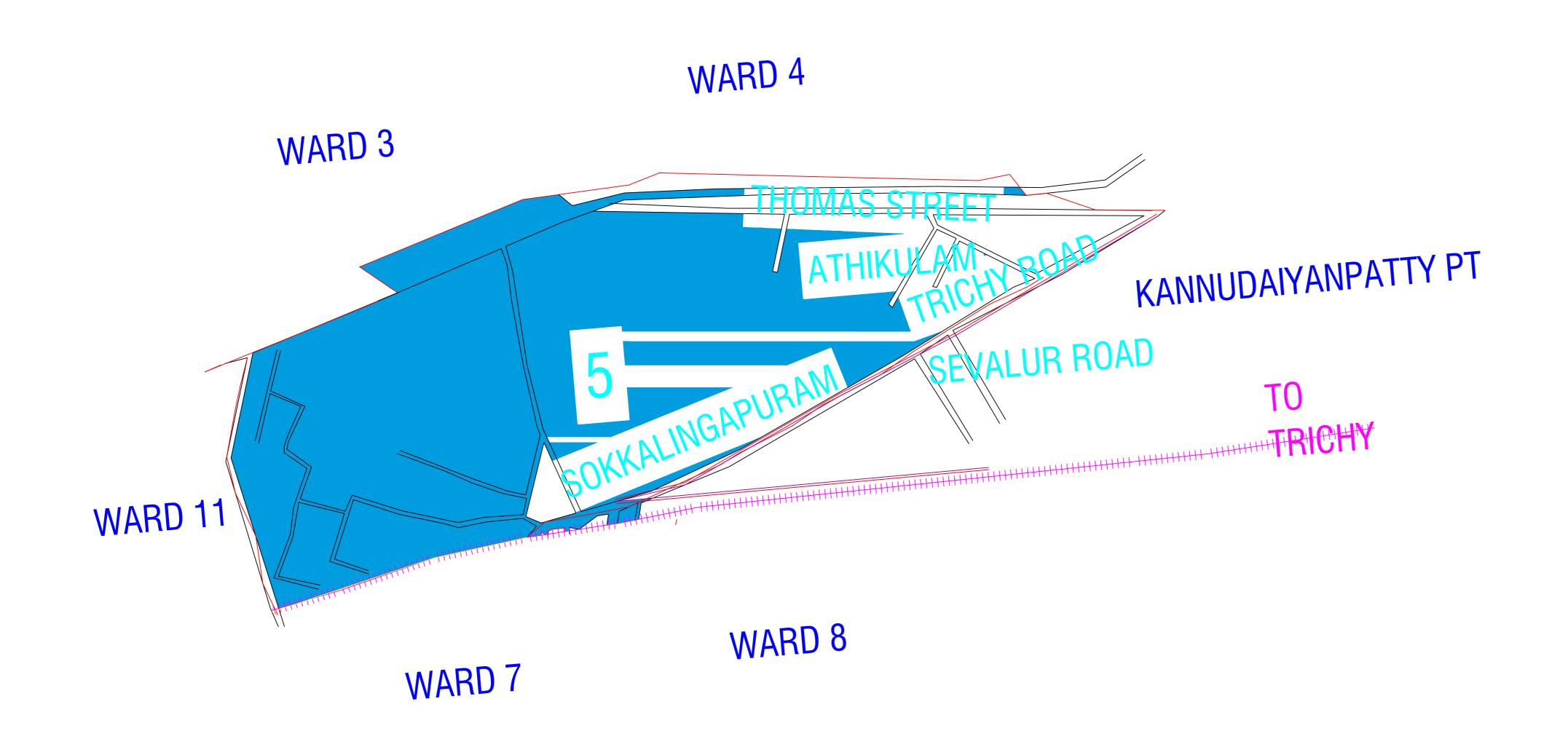
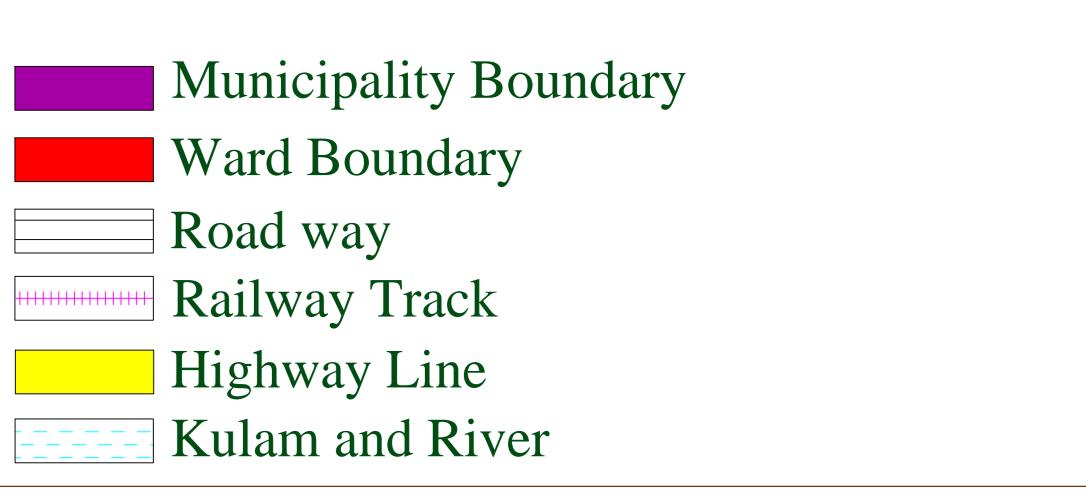
THIRUCHIRAPALLI DISTRICT MANAPPARAI MUNICIPALITY Delimitation Ward Map





WARD NO:5

STF	REET NAME:	No. OF RESIDENCY	POPULATION
THA SEN ATH THO SON	CHY ROAD ARMALINGAM STREET ALUR ROAD HIKULAM ROAD OMAS STREET KKALINGAPURAM HAMBARATHANPATTY	60 60 27 88 62 31 74	1449
	TOTAL	402	1449



TOWN PLANNING INSPECTOR

COMMISSIONER
MANAPPARAI MUNICIPALITY